

OUR TOWN | LIONS PARK VIGNETTE


CURBLESS STREET FOR STORMWATER INFILTRATION AND PEDESTRIAN ENHANCEMENT


TOWN COMMONS

STRING LIGHTS/BANNERS EXISTING RESIDENTIAL TOWN XERISCAPE GARDENS m 11 Π \square 111












OUR TOWN | LIONS PARK VIGNETTE







OUR TOWN | PAN & FORK SITE VIGNETTE





OUR TOWN | MIDLAND SPUR 'FESTIVAL STREET'






SCULPTURE

EVENT LAWN

OUR TOWN | PAN & FORK FROM BAND SHELL

POTENTIAL RESIDENTIAL LOFTS/






OUR TOWN | PEDESTRIAN BRIDGE AT LIBRARY

WAYSIDES ALONG BRIDGE STRUCTURE PROVIDE SEATING OPPORTUNITIES AS WELL AS RIVER VIEWING AND FISHING

RECLAIMED/RESTORED NATURAL RIVERBANK FOR HABITAT AND AESTHETICS





POTENTIAL RESIDENTIAL ACROSS RIVER--TRAIL CONNECTION TO WILLITS



OUR TOWN | FIT TRAIL

AMPLE SIGNAGE IDENTIFIES EXERCISE (REFLEXOLOGY) STATIONS, WAYFINDING, AND INTERPRETIVE


NATURALIZED, RESTORED RIVER BANK PROVIDES AREAS FOR ACCESS AS WELL AS OPPORTUNITIES FOR WILDLIFE HABITAT

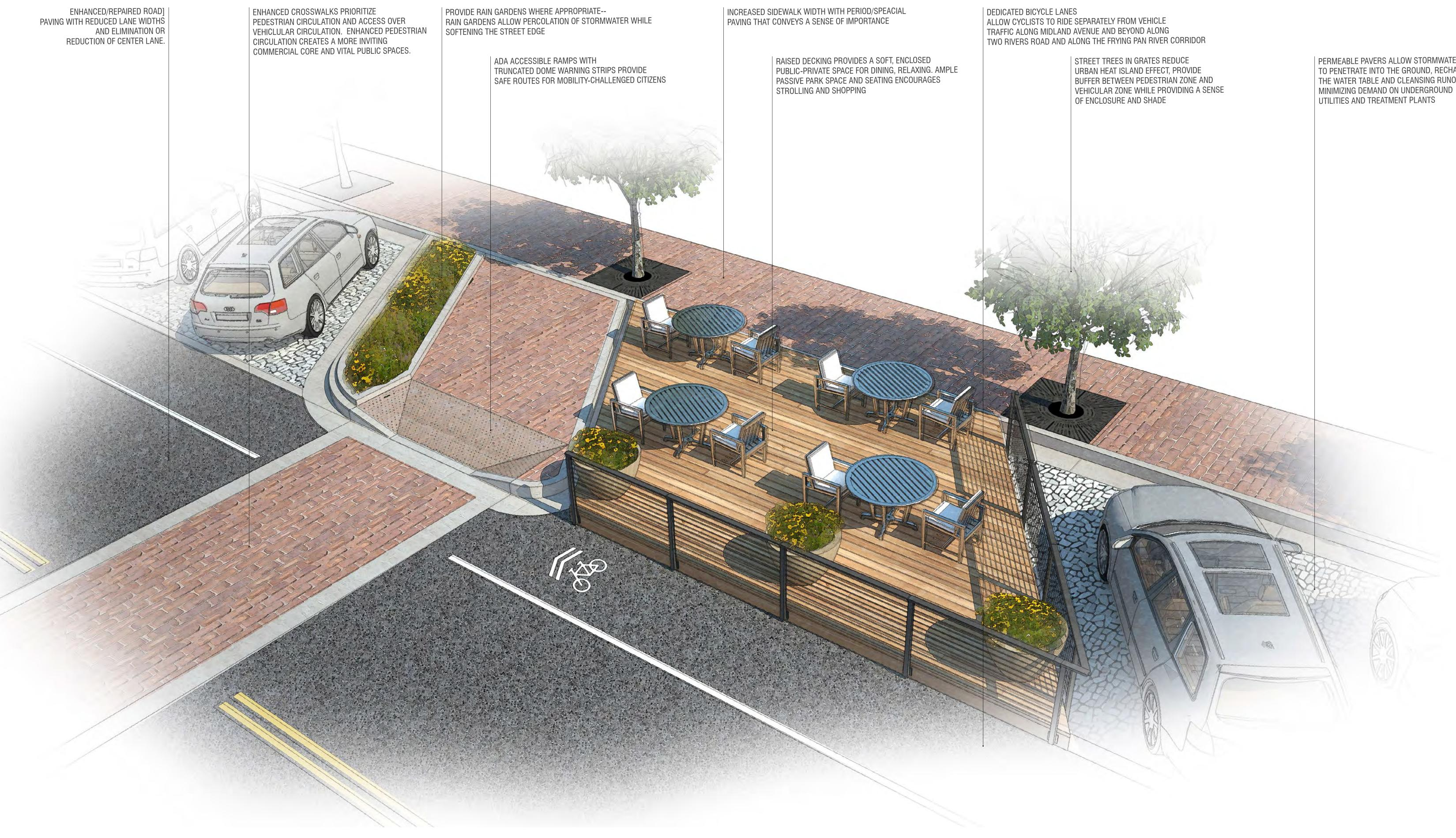
SEATING ELEMENTS AND ALCOVES ALONG BRIDGE PROVIDE SOCIAL SPACES ALONG THE TRAIL

MULTI-USE ORIENTED TRAIL SURFACE WITH CONNECTIONS TO DOWNTOWN BUSINESSES, NEIGHBORHOODS, AND ATTRACTIONS

ELEMENTS








OUR TOWN | MIDLAND PARKLET


PERMEABLE PAVERS ALLOW STORMWATER TO PENETRATE INTO THE GROUND, RECHARGING THE WATER TABLE AND CLEANSING RUNOFF AND






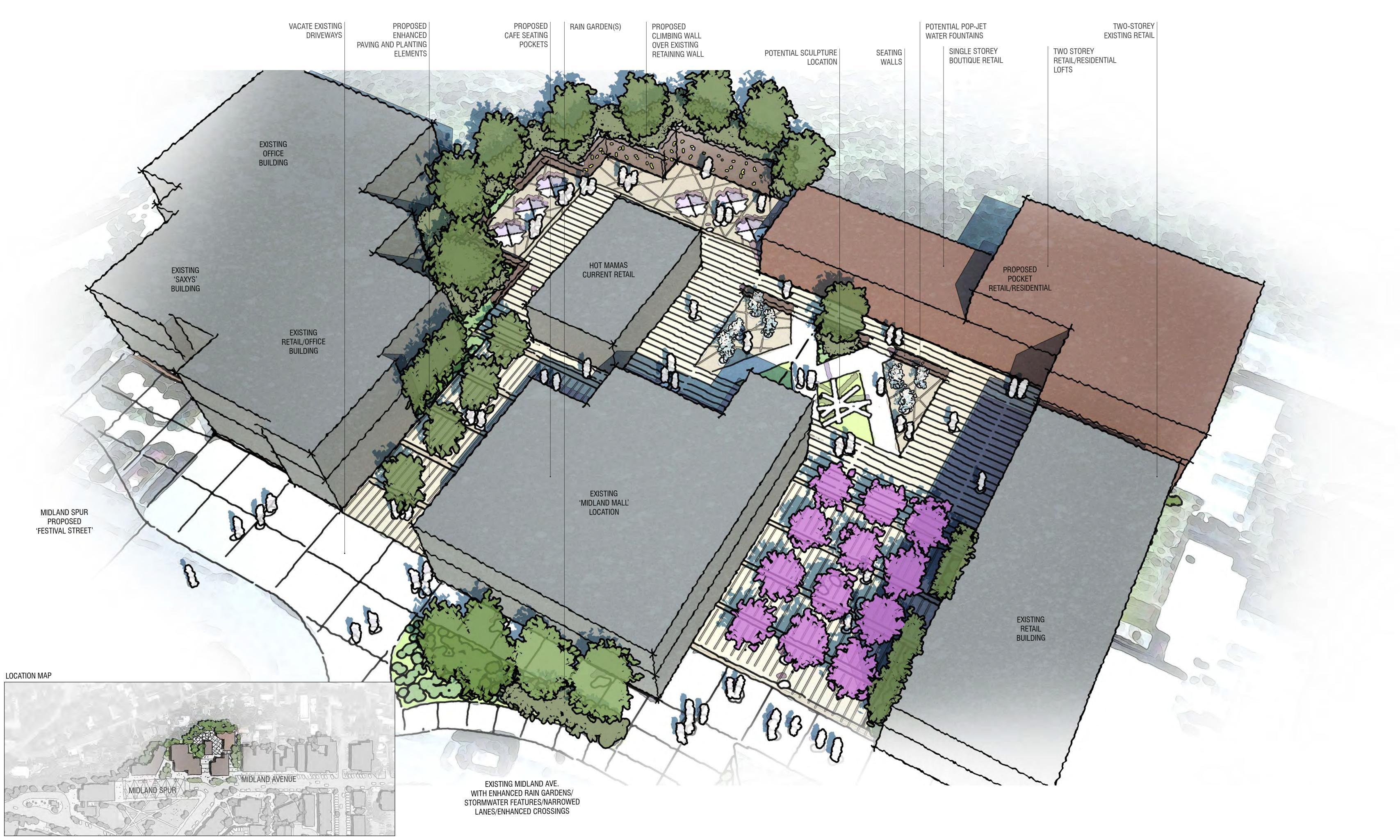
BEFORE

OUR TOWN | MIDLAND AVENUE PARKLET




AFTER







OUR TOWN | HOT MAMA'S POCKET RETAIL






OUR TOWN | RIVER SECTION-VIGNETTE





OUR TOWN | RIVER SECTION-VIGNETTE



OUR TOWN | RIVER SECTION-VIGNETTE

